

Thursday, Sept. 20, 1951
14 Pages 5 Cents
Member Associated Press

Raging Forest Fire Near Forks; Residents Fleeing

Shortly after noon today a fast-traveling forest fire reached the northern limits of the town of Forks. Some of the residents had left and others are alerted to leave at a moment's notice.

The blaze, that started at 3 a.m. today, at Camp creek, was fanned by a northeast wind and traveled southwest at

a terrific pace.

EVACUATION-Mrs. Sherman Parker packs a trunk with family belongings, while her son, Charlie, 15, makes sure bridle for his horse, Chief, isn't left behind, as family prepares to evacuate fire-doomed Forks.

8 The Seitle Cimes Frid., Sept. 21, 1951

Fire-Ravaged Forks a Living Nightmare



Main Office-6th Ave. and Wall St.

106 Pages

VOL. CXLI, No. 23 Second as Second Class Matter at Seattle, Water.

eckly

-

SEATTLE, SUNDAY, SEPTEMBER



EVANTATION IN FORKS.—This is wearlags of Goorley Lumber Co., wmill destroyed in Obyeque Protected forcet fire. Manager George ask estimated severall less at \$50,000. Chain in forground and

rollers amid debels from from in eight nanter were part of "grees chain," which occurred north saved himber. The mill she he a quantity of valuable ylear soder tog.

- (Post-Intelligetion Photo by John M. "Blatte" Hiller.)

Bainbridge Island, December 1957



Murden Cove, September 1991



Point White Way, October 1998



Bainbridge firefighters Monday afternoon tackle a brush fire caused by an illegal burn of construction waste, on Gangmarken Way off Point White Drive. The resident who started the

blaze, who may face a criminal citation for his actions, described himself to fire officials at the scene as "a dummy."

There have been at least 454 vegetation fires on the Island since 1989







...could this be your house one day???



The natural beauty of Bainbridge Island is a major part of its quality of life



Many people are moving into homes in and around natural areas—and are facing a high risk of loss from wildfire



Living in the "WUI": the Wildland-Urban Interface



Current levels of emergency resources are inadequate in the event of a major wildfire





The problem:

How do we maintain the amenities of our region's natural beauty and minimize the risk of a wildfire disaster?






Developing a CWPP is the first step toward more extensive mitigation efforts





Prepared by: Jennifer Hinderman. Firewis Al Craney, CF District Fore: Skagir Conservation District





Prepared by Bainbridge Island Fire Department and Peninsula College
June 2010



Pacific Northwest

NATIONAL FIRE PLAN

Home

FA0s

National Fire Plan

Contact Us

Grants

Community Assistance Grants
Community Assistance Grants
APPLY

Accomplishments

Archive

Links

Federal Agencies, States & Communities Working Together

Community Assistance Grants Program in Oregon and Washington

2009 Tentatively Selected Grants

To take a look at the 2009 Tentatively Selected Grants, click here.

2008 Tentatively Selected Grants

To take a look at the 2008 Tentatively Selected Grants, click here.

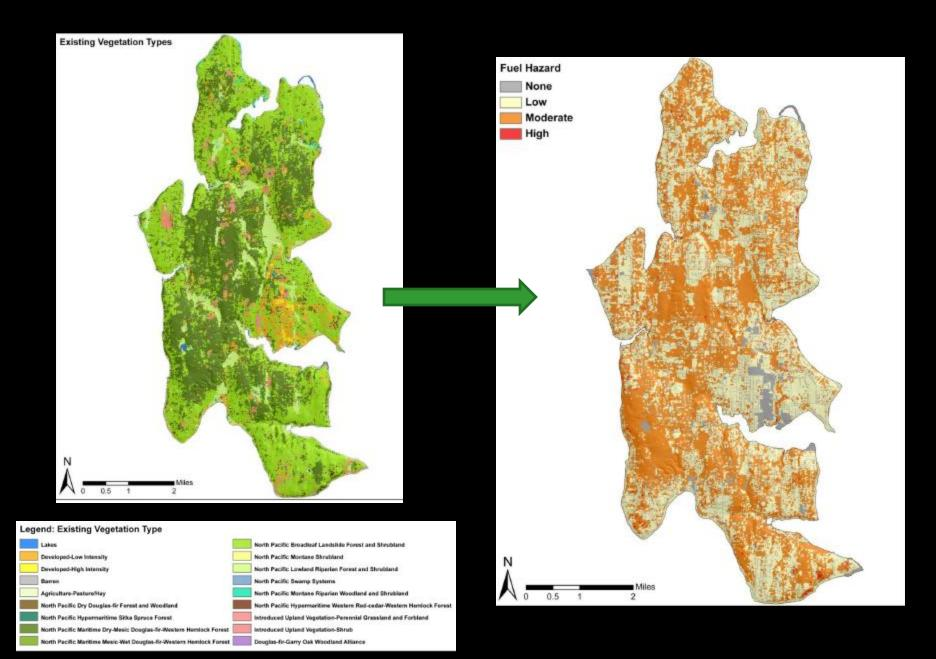
Community Assistance Grants Program

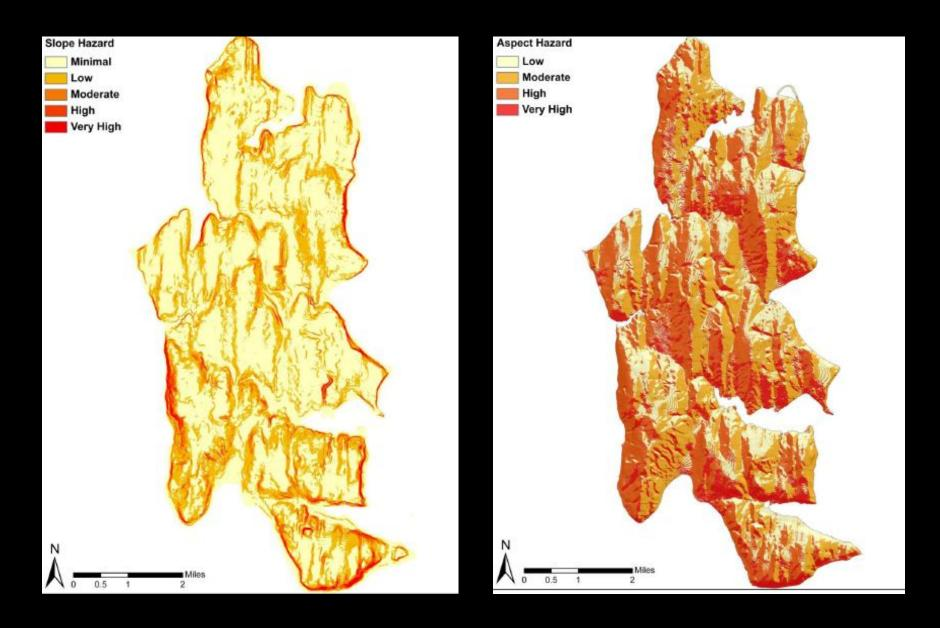
Background

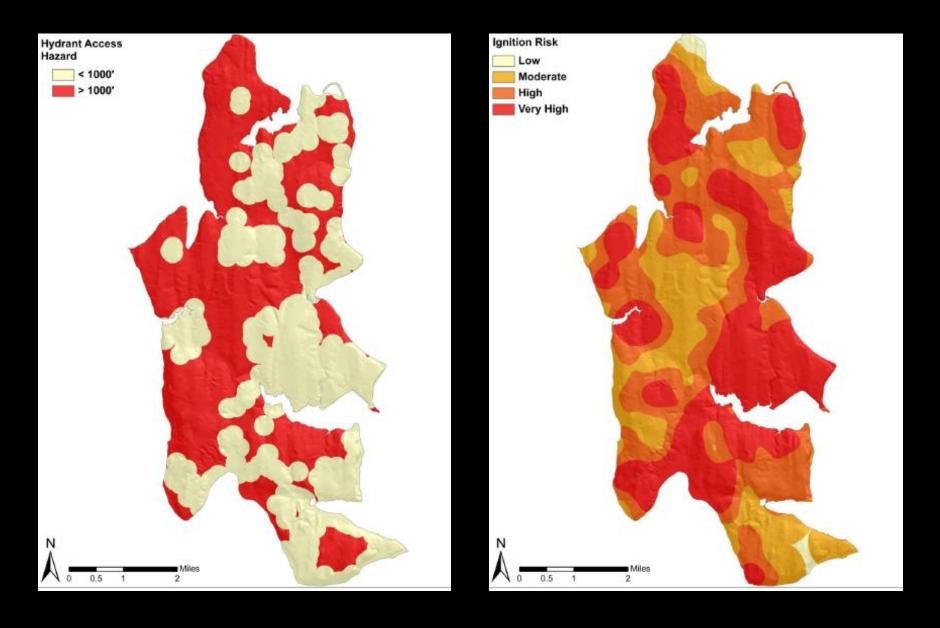
PNW National Fire Plan Grants

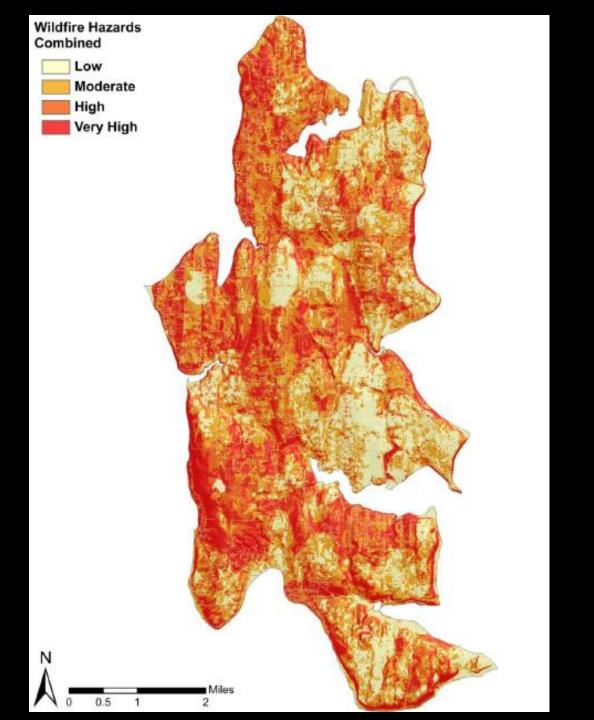
Briefing Paper

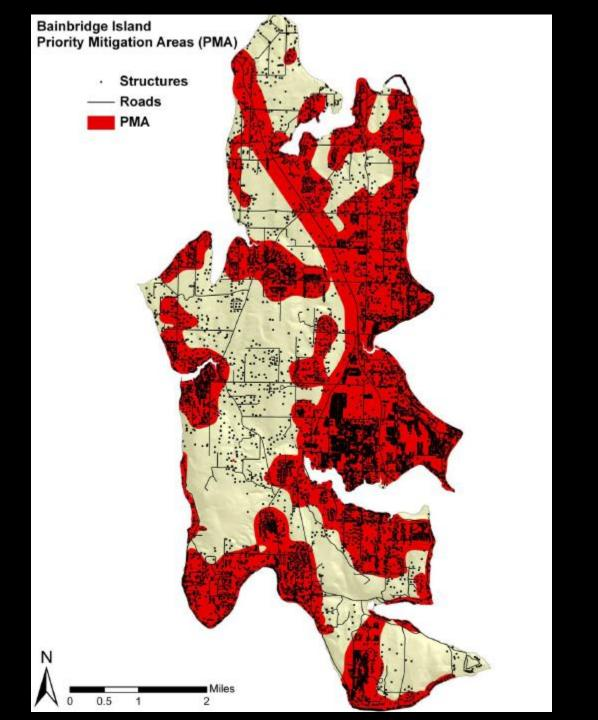
Learn How to Apply

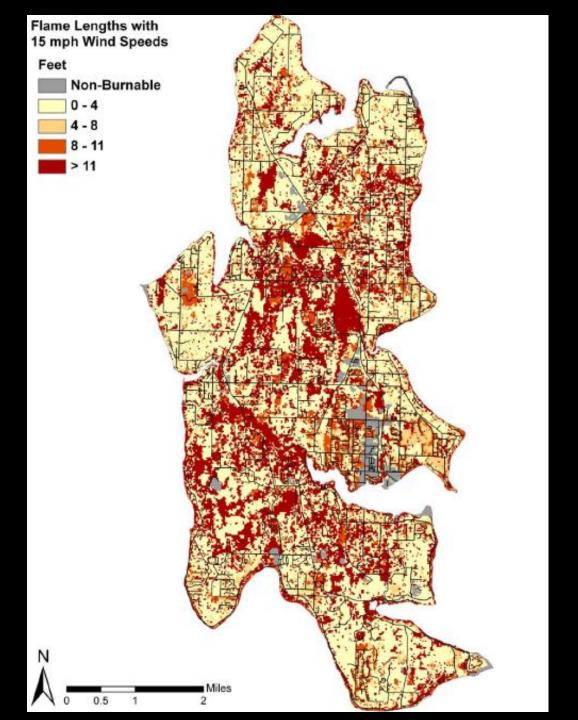












Wildfire is Inevitable Bainbridge Island Vegetation Fires 1989-2009 Fires

Neighborhood Assessments and Public Outreach





Firewise Landscaping







Firewise Landscaping in WA



Firewise Construction

